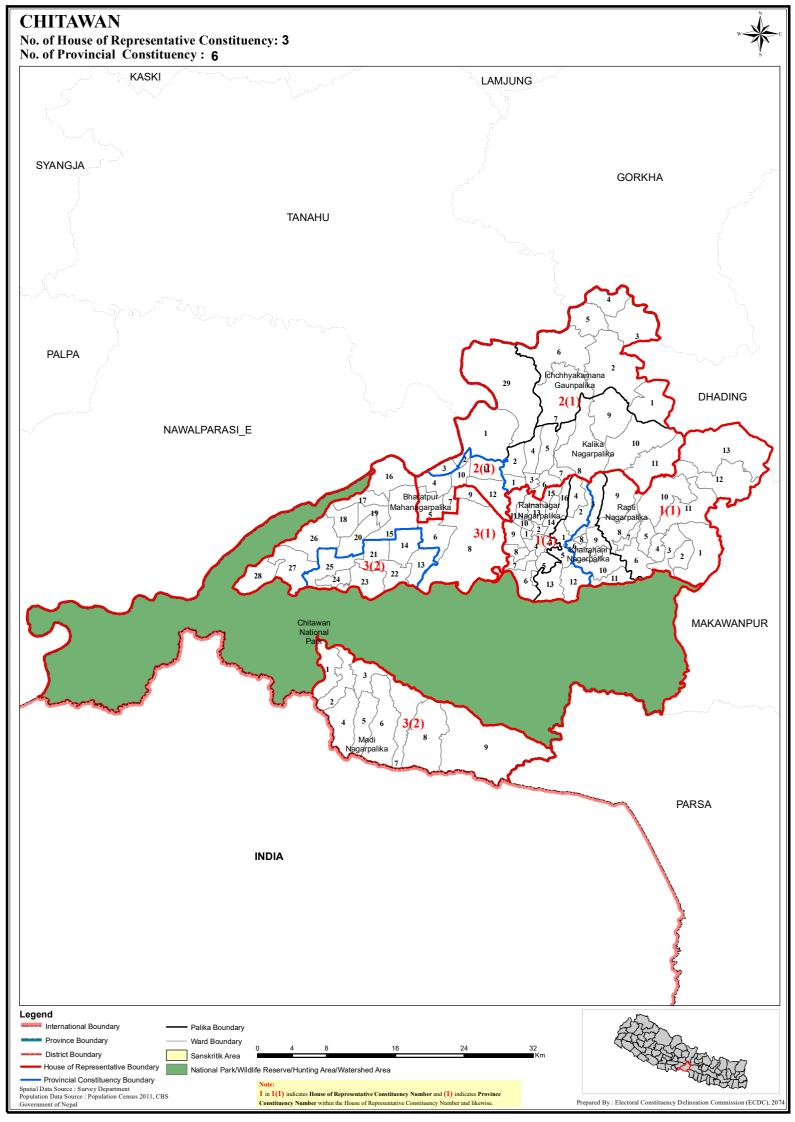
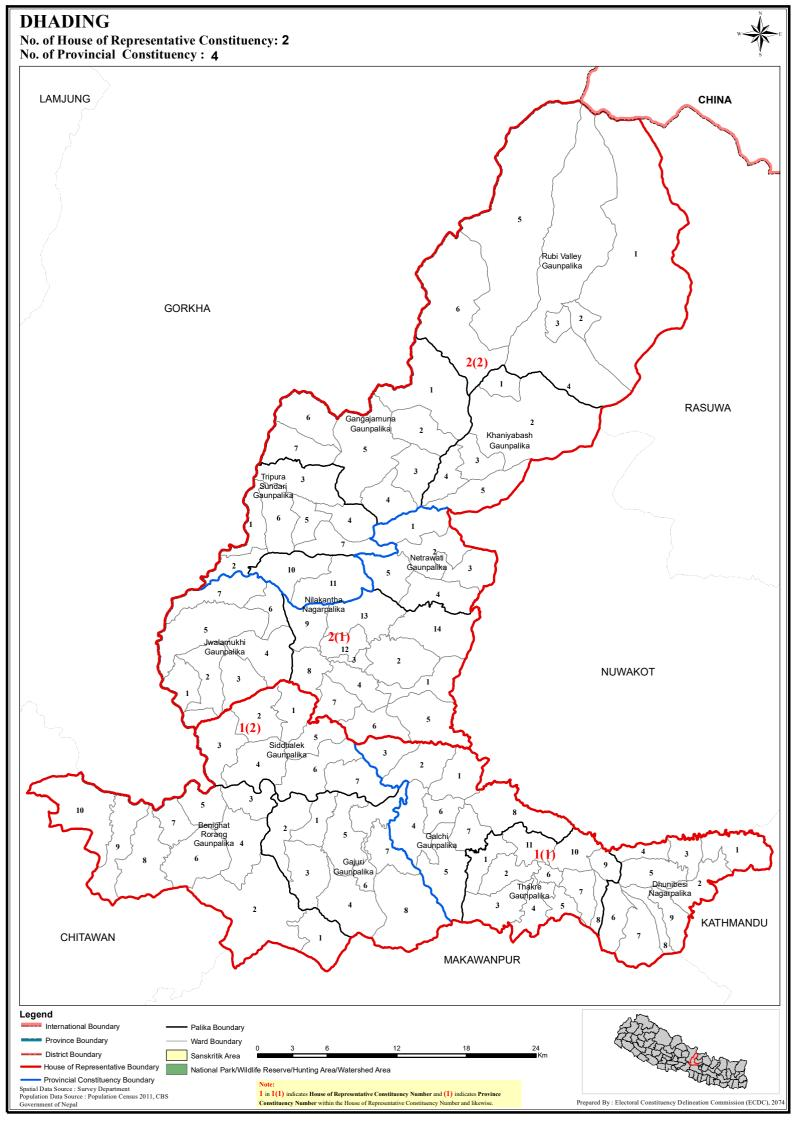
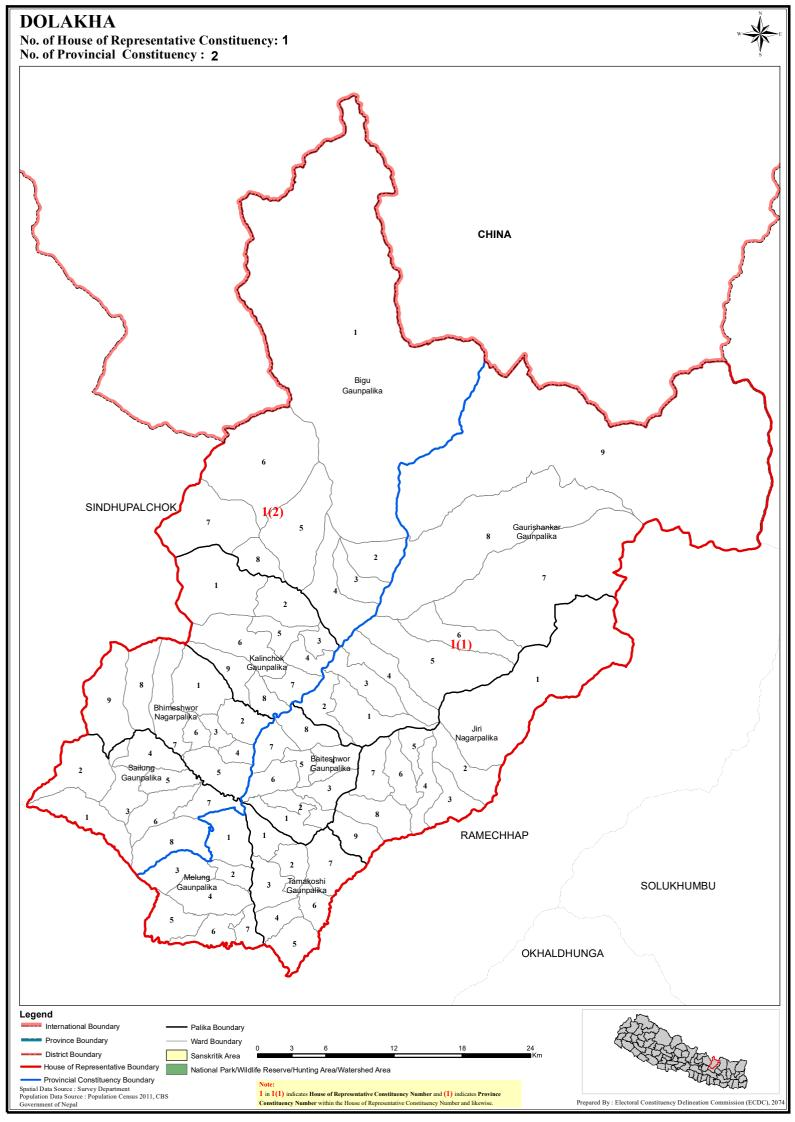
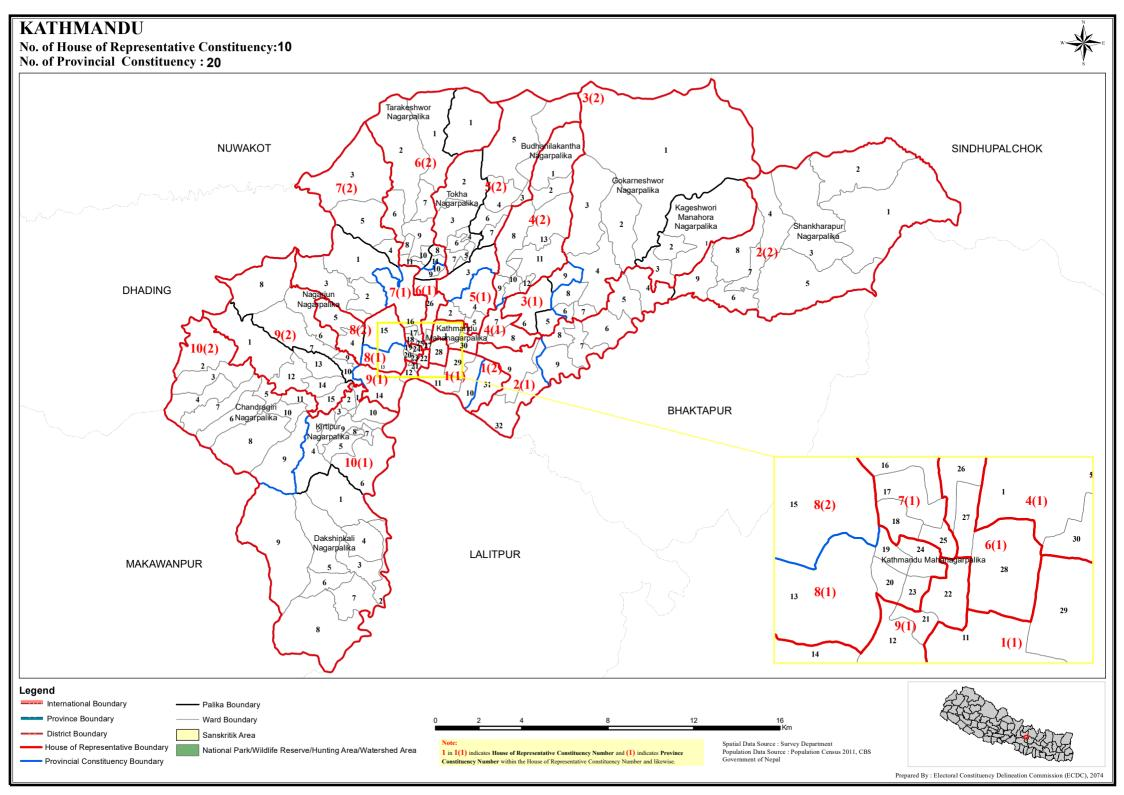
BHAKTAPUR No. of House of Representative Constituency: 2 No. of Provincial Constituency: 4 KATHMANDU Changunarayan Nagarpatika Madhyapur Thimi Nagarpalika Bhaktapur Nagarpalika KABHREPALANCHOK Suryabinayak Nagarpalika LALITPUR Legend International Boundary Palika Boundary Province Boundary Ward Boundary District Boundary Sanskritik Area Spatial Data Source: Survey Department House of Representative Boundary National Park/Wildlife Reserve/Hunting Area/Watershed Area Population Data Source : Population Census 2011, CBS Government of Nepal 1 in 1(1) indicates House of Representative Constituency Number and (1) indicates Province Provincial Constituency Boundary Constituency Number within the House of Representative Constituency Number and likewise. Prepared By: Electoral Constituency Delineation Commission (ECDC), 2074

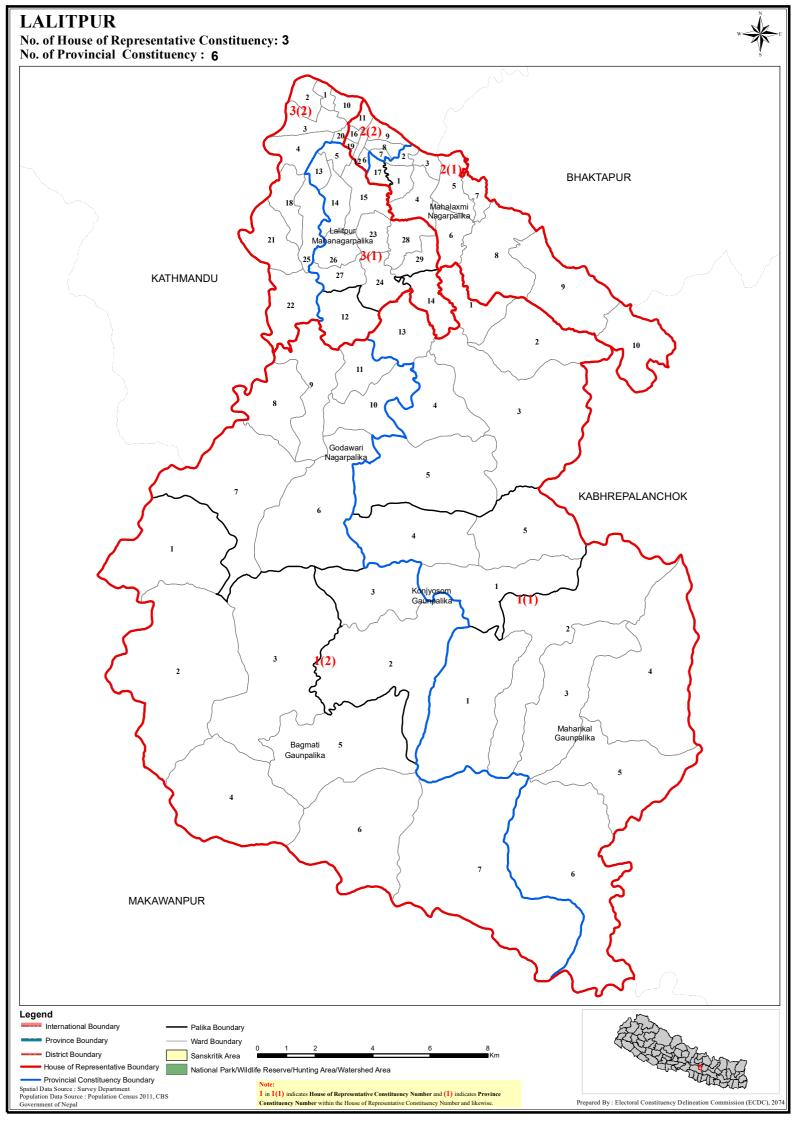


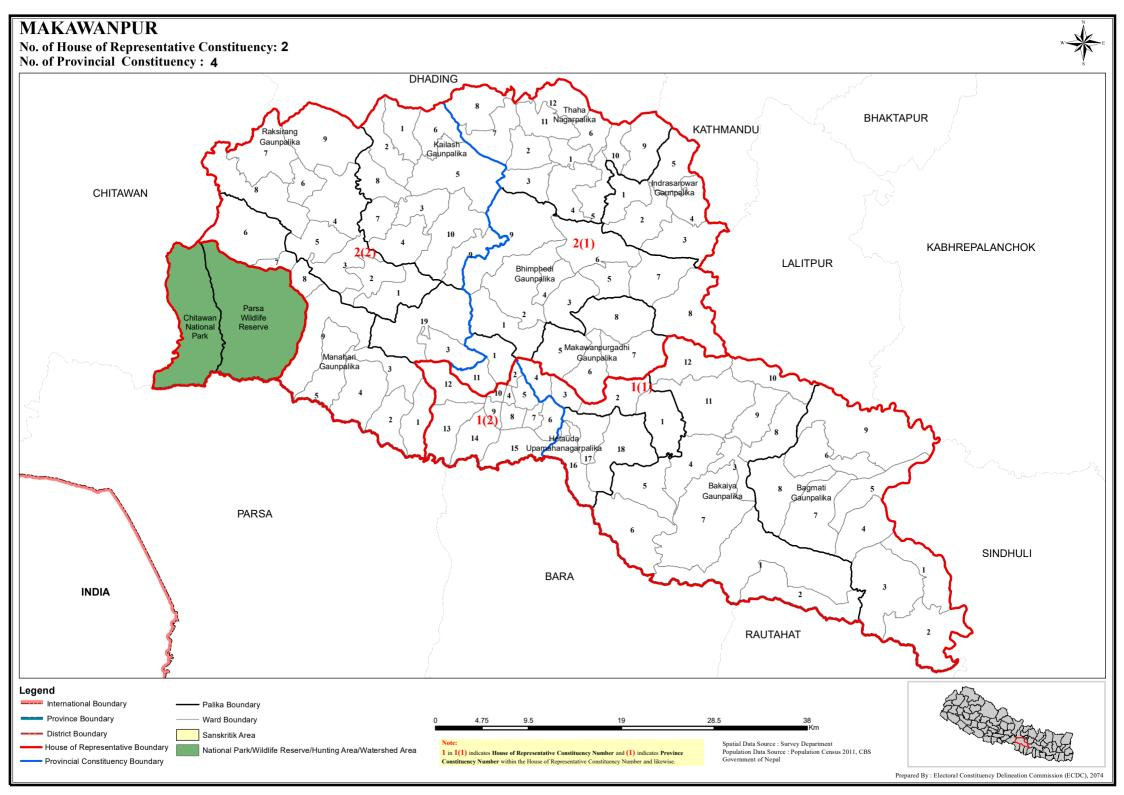


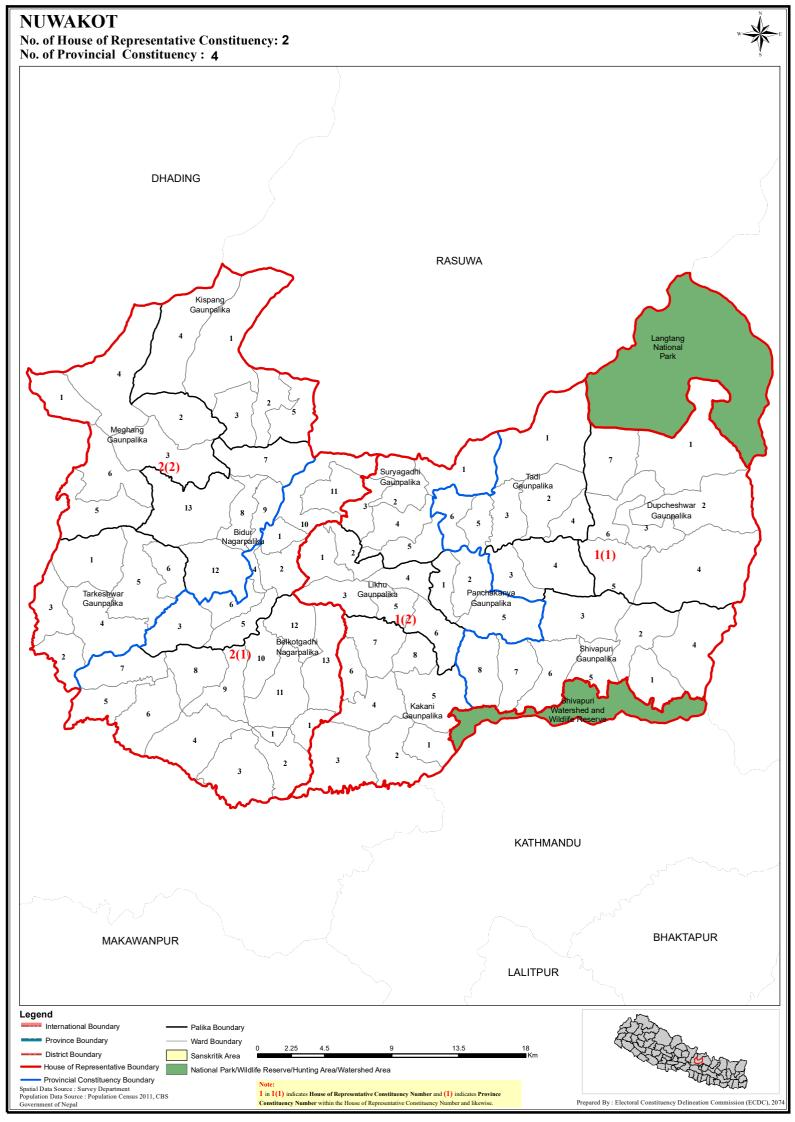


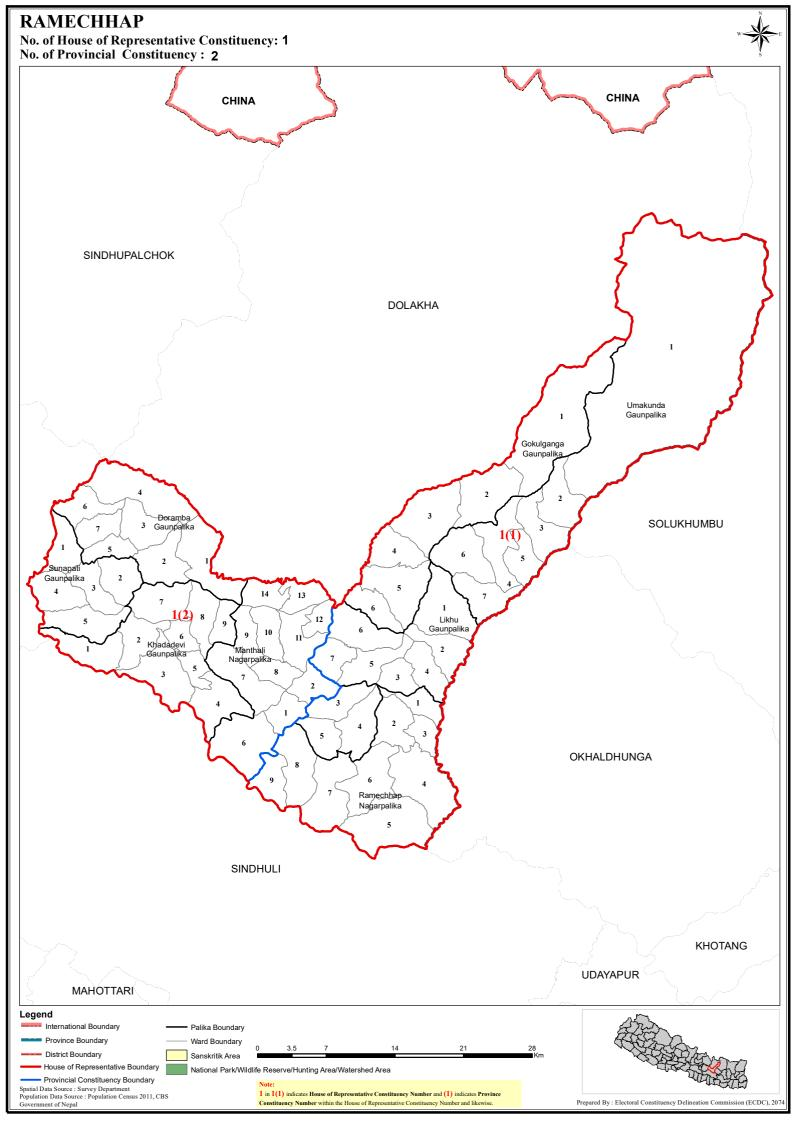
KABHREPALANCHOK No. of House of Representative Constituency: 2 No. of Provincial Constituency: 4 NUWAKOT KATHMANDU SINDHUPALCHOK Mandandeupur -Nagarpalika BHAKTAPUR Bhumlu Banepa Vagarpalika Panchkhal Nagarpalika Dhulikhel Nagarpalika 12 11 Chaurideurali 3 Gaunpalika 13 Nagarpalik Namobue 12 Bethanchowk Gaunpalika LALITPUR Temał RAMECHHAP Roshi Gaunpalika 1(1) 10 11 Khanikhola Mahabharat Gaunpalika MAKAWANPUR SINDHULI Legend International Boundary Palika Boundary Province Boundary Ward Boundary District Boundary Sanskritik Area House of Representative Boundary National Park/Wildlife Reserve/Hunting Area/Watershed Area Provincial Constituency Boundary Spatial Data Source : Survey Department Population Data Source : Population Census 2011, CBS Government of Nepal 1 in 1 (1) indicates House of Representative Constituency Number and (1) indicates Province Constituency Number within the House of Representative Constituency Number and likewise.Prepared By: Electoral Constituency Delineation Commission (ECDC), 2074

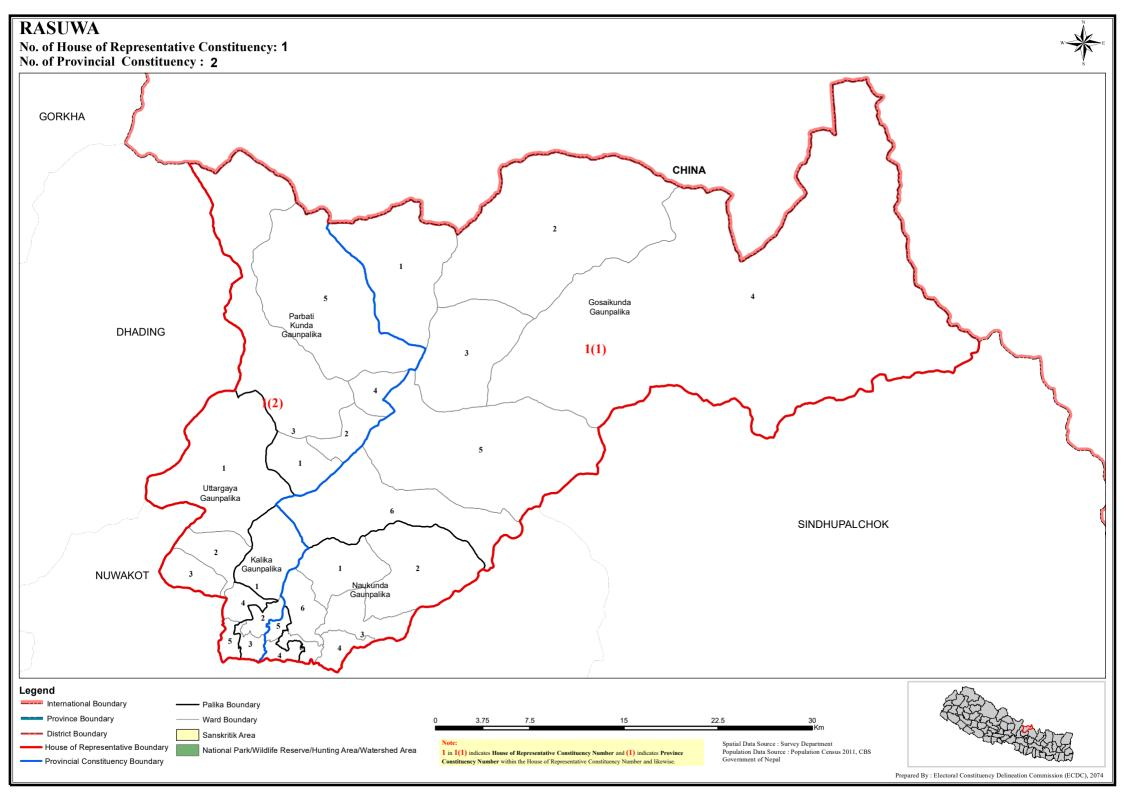












SINDHULI No. of House of Representative Constituency: 2 No. of Provincial Constituency: 4 KABHREPALANCHOK Ghanglek RAMECHHAP Gaunpalika ∠Gaunpalika OKHALDHUNGA Hariharpurgadhi 3 Golanjor Gaunpalika Gaunpalika Gaunpalika MAKAWANPUR 12 Phikkal Nadarpalika Tinpatan Gaunpalika RAUTAHAT UDAYAPUR Dudhouli Nagarpalika SARLAHI 14 MAHOTTARI DHANUSHA Legend International Boundary Palika Boundary Province Boundary Ward Boundary District Boundary Sanskritik Area Spatial Data Source: Survey Department House of Representative Boundary National Park/Wildlife Reserve/Hunting Area/Watershed Area Population Data Source : Population Census 2011, CBS Government of Nepal 1 in 1(1) indicates House of Representative Constituency Number and (1) indicates Province Provincial Constituency Boundary Constituency Number within the House of Representative Constituency Number and likewise. Prepared By: Electoral Constituency Delineation Commission (ECDC), 2074

